

DRAFT

Stage 1 and 2 Archaeological Assessments
281 Chippawa Road
Parts 1–3, Plan 59R-6507
City of Port Colborne
Regional Municipality of Niagara
Part of Lot 25, Concession 2
Geographic Township of Humberstone
Former Welland County, Ontario

Prepared for **Terry Graham** 313-247 King Street Alliston, ON L9R 1N4 Tel: (705) 994-3485

Licensed under
P.J. Racher
MHSTCI Licence #P007
PIF #P007-1223-2021
ARA File #2021-0141

17/12/2021

Supplementary Documentation

TABLE OF CONTENTS

1.0 SUPPLEMENTARY DOCUMENTATION	1
1.1 Detailed Site Location Information	1
2.0 SD MAPS	2
LIST OF SD MAPS	
SD Map 1: Features of Potential with Site Information	2
SD Map 2: Locations of Identified Sites	3
SD Map 3: Field Methods with Site Information (Aerial Image)	4
SD Map 4: Field Methods with Site Information (Survey Plan)	5
SD Map 5: Site 1	6
SD Map 6: Site 2	7
SD Map 7: Site 3	8
SD Map 8: Site 6	9
SD Map 9: Site 7	10
SD Map 10: Sites 8, 11 and 12	11

1.0 SUPPLEMENTARY DOCUMENTATION

1.1 Detailed Site Location Information

In keeping with Section 7.6.1 of the 2011 Standards and Guidelines for Consultant Archaeologists, detailed site location information was not included within the project report. The previously identified archaeological sites falling within 300 m of the study area are shown in SD Map 1. The locations of the sites identified during the subject investigation appear in SD Map 2–SD Map 4, and detailed views of the assessment results are presented in SD Map 5–SD Map 10. The GPS coordinates for the sites appear in SD Table 1. These data should be excluded from the Ontario Public Register of Archaeological Reports.

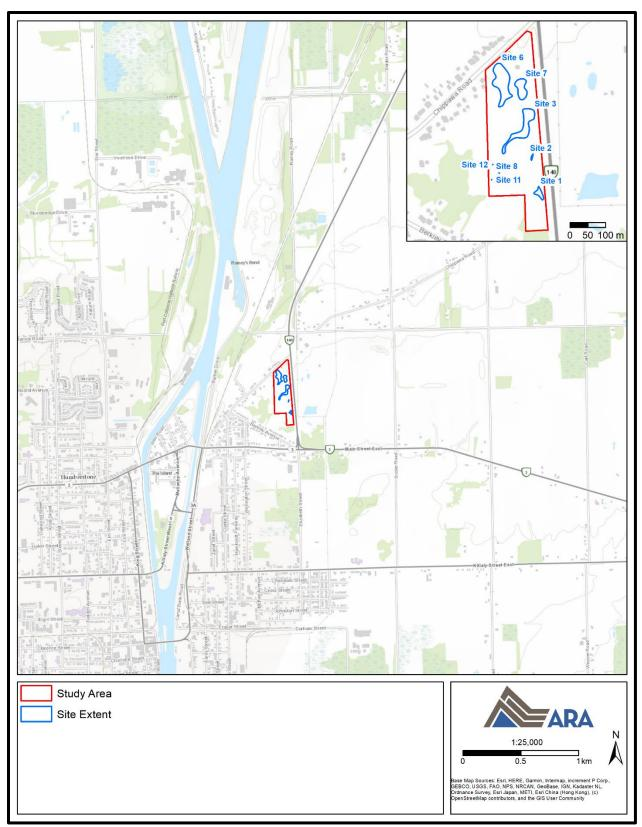
SD Table 1: GPS Co-ordinates

SD Table 1: GPS Co-ordinates					
Site Identifier	Point Location	UTM Zone	Easting (m)	Northing (m)	
	Centre	17	644,061	4,751,668	
	North	17	644,057	4,751,686	
Site 1 (AfGt-331)	East	17	644,072	4,751,652	
	South	17	644,070	4,751,649	
	West	17	644,044	4,751,667	
	Centre	17	644,039	4,751,768	
G: - 2 (A 6G+ 222)	North	17	644,042	4,751,778	
Site 2 (AfGt-332)	South	17	644,037	4,751,760	
	West	17	644,037	4,751,767	
	Centre	17	644,018	4,751,840	
	North	17	644,030	4,751,903	
Site 3 (AfGt-333)	East	17	644,047	4,751,888	
	South	17	643,957	4,751,778	
	West	17	643,980	4,751,831	
Site 6 (AfGt-334)	Centre	17	643,951	4,751,978	
	North	17	643,945	4,752,033	
	East	17	643,984	4,751,943	
	South	17	643,947	4,751,910	
	West	17	643,928	4,751,975	
	Centre	17	644,012	4,751,959	
	North	17	644,016	4,751,987	
Site 7 (AfGt-335)	East	17	644,024	4,751,955	
	South	17	644,009	4,751,931	
	West	17	643,989	4,751,972	
Site 8	Centre	17	643,946	4,751,724	
Site 11	Centre	17	643,925	4,751,705	
Site 12	Centre	17	643,929	4,751,748	

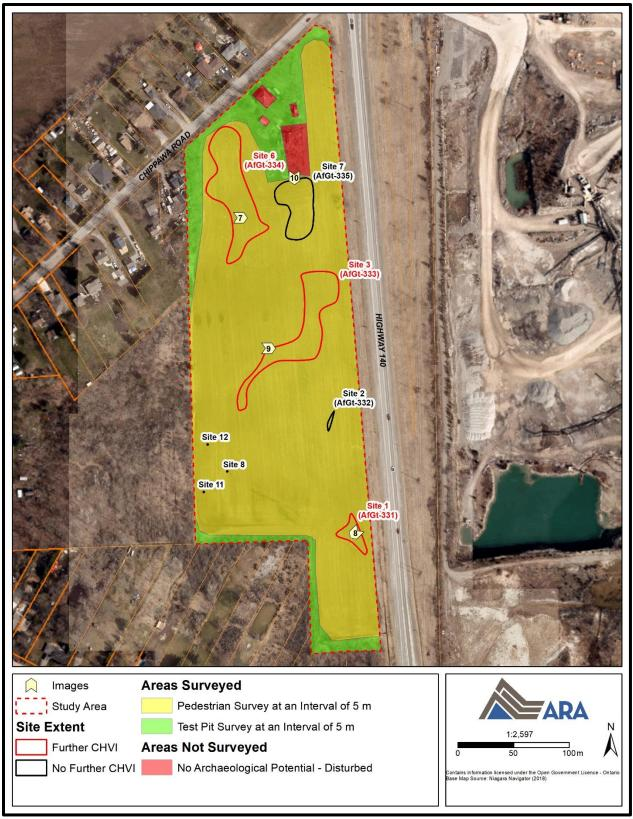
2.0 SD MAPS



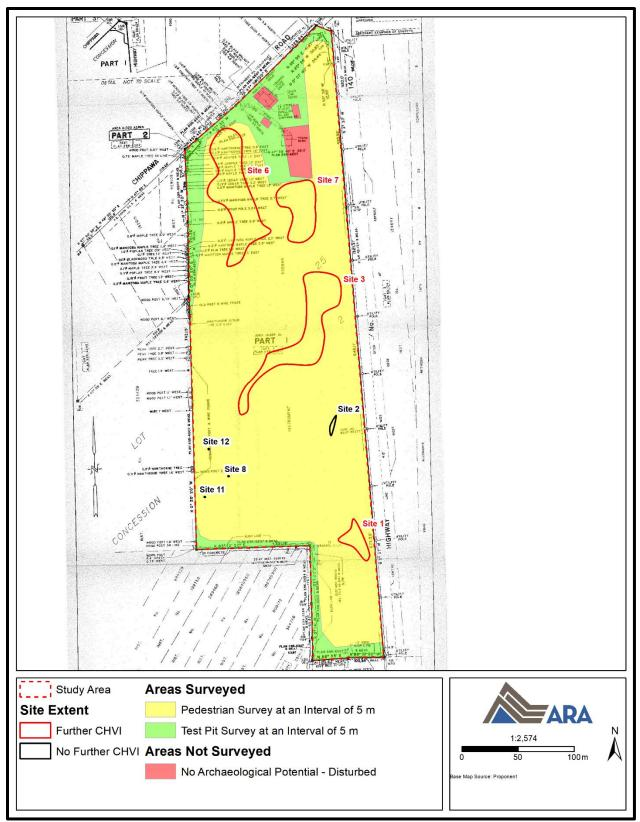
SD Map 1: Features of Potential with Site Information (Produced under licence using ArcGIS® software by Esri, © Esri)



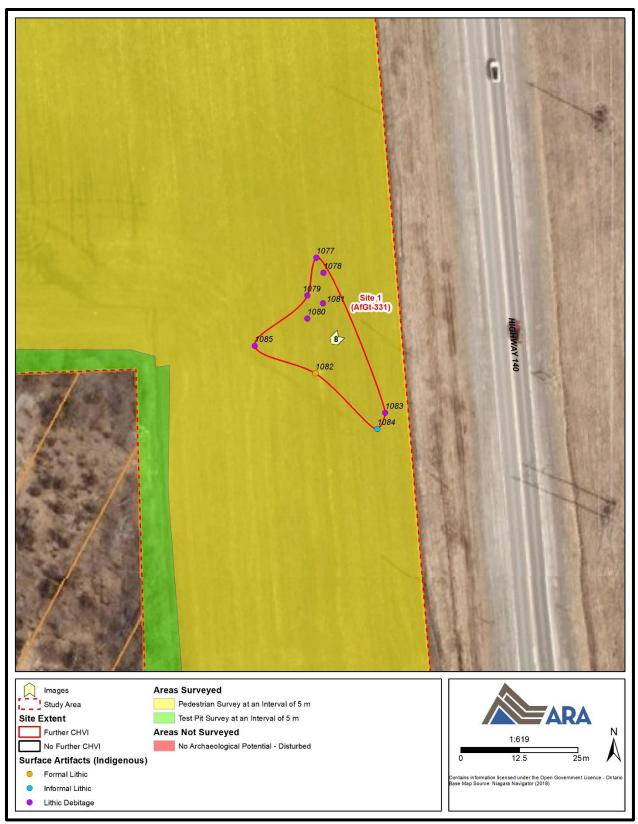
SD Map 2: Locations of Identified Sites (Produced under licence using ArcGIS® software by Esri, © Esri)



SD Map 3: Field Methods with Site Information (Aerial Image) (Produced under licence using ArcGIS® software by Esri, © Esri)



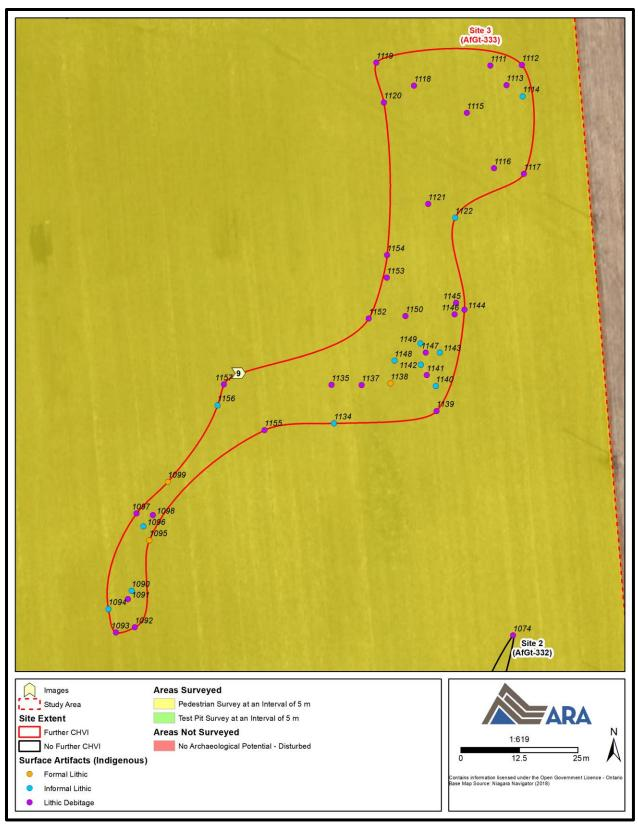
SD Map 4: Field Methods with Site Information (Survey Plan) (Produced under licence using ArcGIS® software by Esri, © Esri)



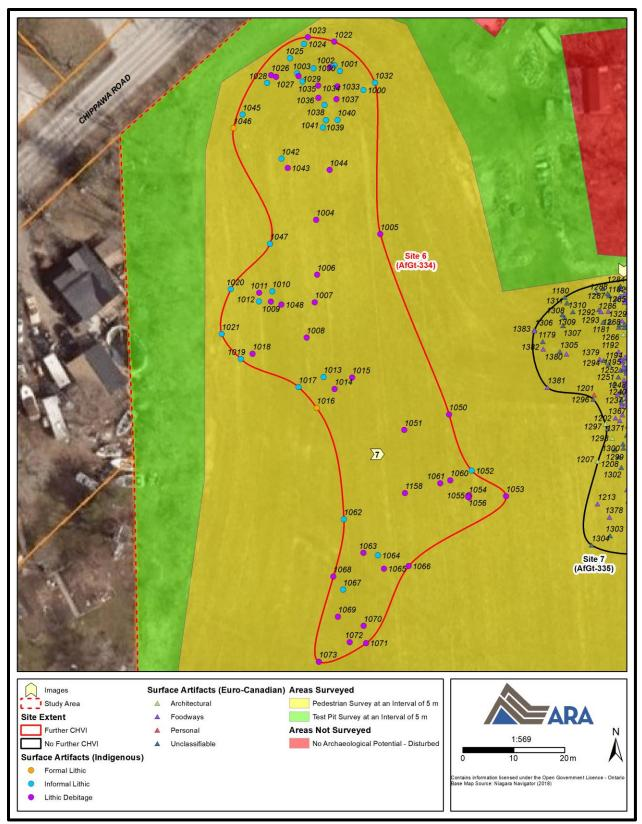
SD Map 5: Site 1 (Produced under licence using ArcGIS® software by Esri, © Esri)



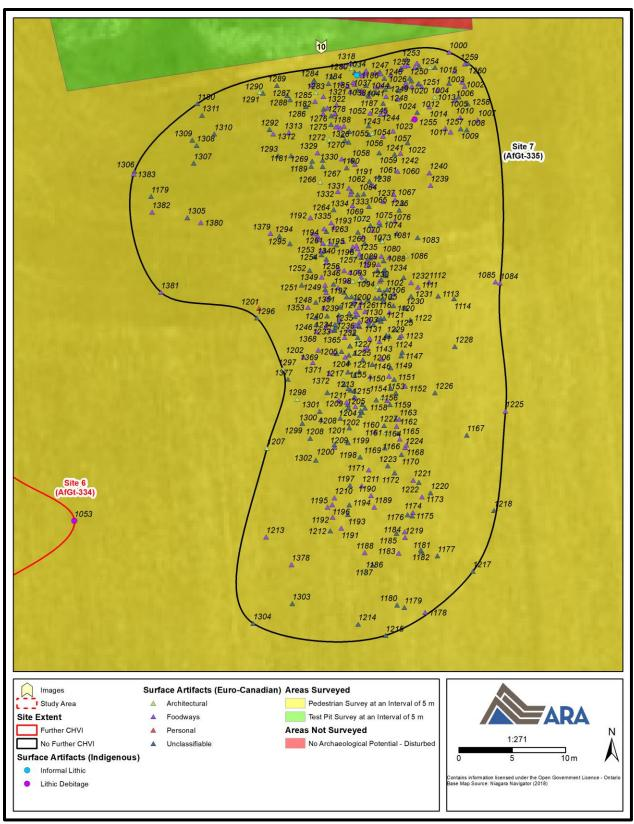
SD Map 6: Site 2 (Produced under licence using ArcGIS® software by Esri, © Esri)



SD Map 7: Site 3 (Produced under licence using ArcGIS® software by Esri, © Esri)



SD Map 8: Site 6 (Produced under licence using ArcGIS® software by Esri, © Esri)



SD Map 9: Site 7 (Produced under licence using ArcGIS® software by Esri, © Esri)



SD Map 10: Sites 8, 11 and 12 (Produced under licence using ArcGIS® software by Esri, © Esri)